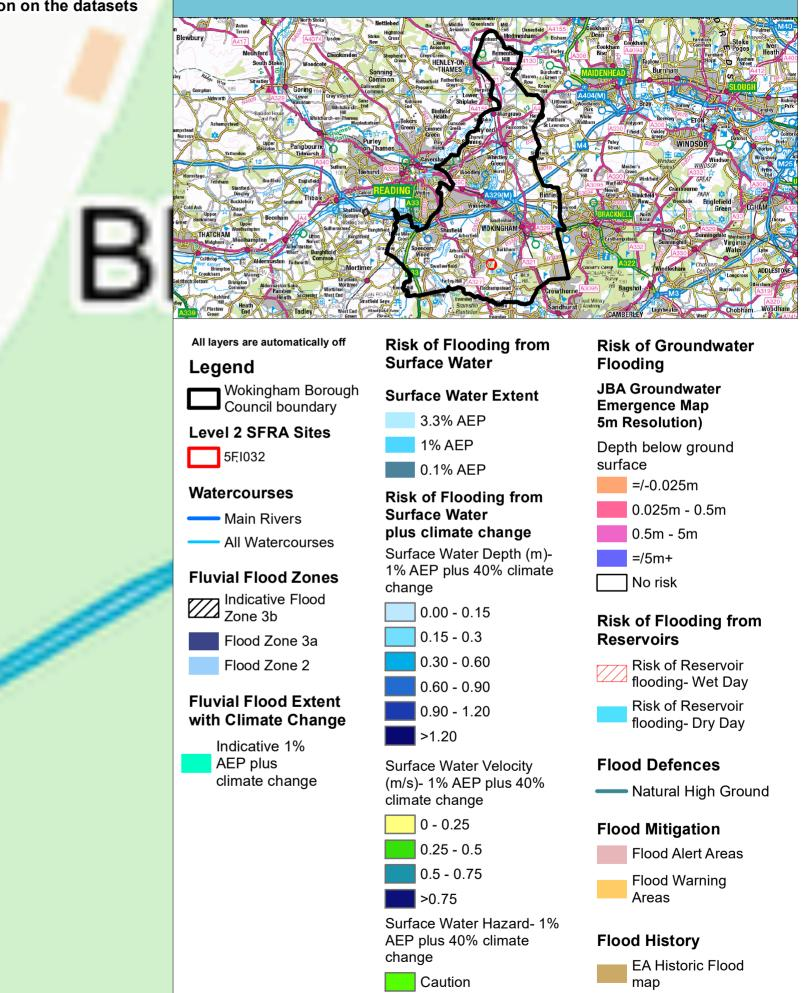
Please refer to Main Report and Site Summary Table for further information on the datasets




nce Survey mapping with the permission nery Office. © Crown copyright. (2023) fringes Crown copyright and may lead to pro

5FI032

Site Ref:

This document is the property of Jeremy Benn Associates Ltd.It shall not be reproduced in whole or in part nor disclosed to a third party, without the permission of Jeremy Benn Associates Ltd.




IDT-JBAU-XX-XX-MP-HM-0002-GeoPDF 5FI032

Notes

Please see the accompanying user guide of the SFRA report for further guidance on the sources of data included within the map. This map should be opened using Adobe Acrobat Reader.





Wokingham Level 2 Strategic Flood Risk Assessment

- Dangerous for some
- Dangerous for most
- Dangerous for all

=/-0.025m
